

Md. Dept. of Agriculture

Garage/SHA/County/Municipal

Golf Course/Country Club

Farmers Market

Gate/Barricade

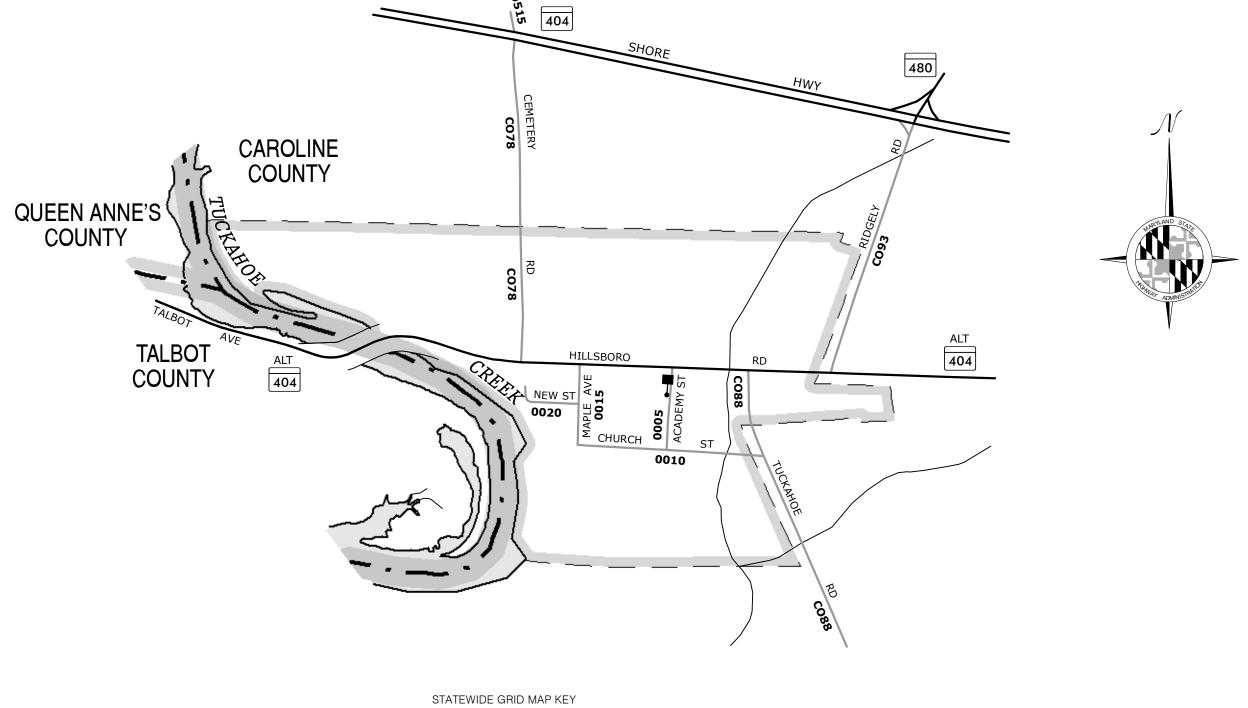
▲ Salt Dome

School

V VEIP Station

Shopping Center/Mall

Yacht Club/Marina

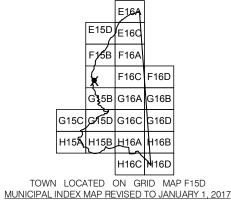


50

20 1234

CO1234

GV1234



INFORMATION SUMMARY

ACTS OF GENERAL ASSEMBLY, 1983 REVISED TO JULY 1, 1983 HIGHWAYS REVISED TO JANUARY 1, 2017 PHOTO REVISED: 2016 CENSUS 161 (2010)

THIS MAP WAS CREATED USING MARYLAND STATE PLANE COORDINATE 5,000 FOOT GRID VALUES BASED ON THE 1983/1991 NORTH AMERICAN DATUM(NAD) HARN.

DISCLAIMER: THE DATA AND RELATED MATERIALS CONTAINED HEREIN ARE PROVIDED 'AS IS' AND WERE CREATED TO MEET A SPECIFIC BUSINESS NEED OF THE MARYLAND STATE HIGHWAY ADMINISTRATION (SHA). ANY OTHER USE, WHILE NOT PROHIBITED, IS THE SOLE RESPONSIBILITY OF THE USER WHO SHALL ASSUME ALL LIABILITY REGARDING THE FITNESS OF USE OF THE INFORMATION. MUNICIPAL BOUNDARIES ARE BASED ON DATA OBTAINED FROM THE MARYLAND DEPARTMENT OF PLANNING (MDP).

HILLSBORO

ROUTE NUMBER INDEX MAP **CAROLINE COUNTY MARYLAND**

PREPARED BY THE

MARYLAND DEPARTMENT OF TRANSPORTATION

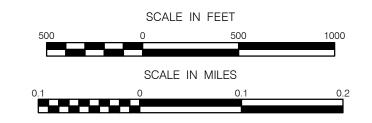
STATE HIGHWAY ADMINISTRATION

IN COOPERATION WITH THE

U.S. DEPARTMENT OF TRANSPORTATION

FEDERAL HIGHWAY ADMINISTRATION

PUBLISHED: 2017



80